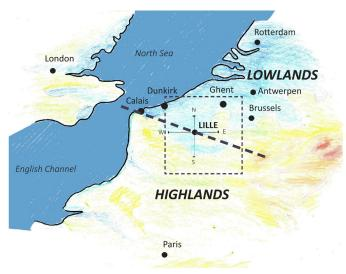
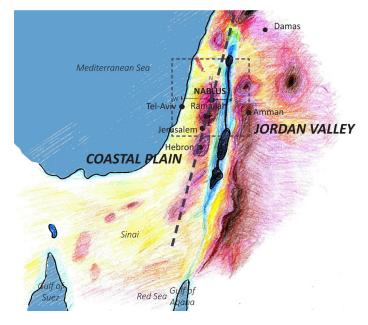




TWO CROSSROAD VALLEYS

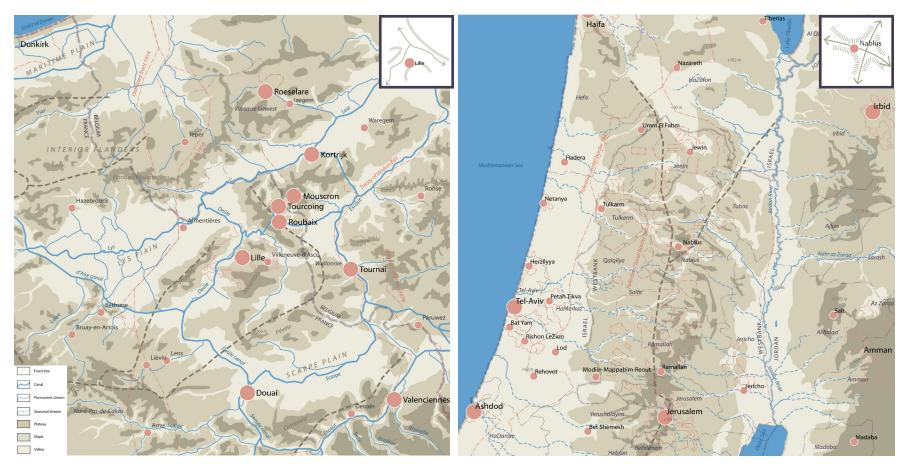
[THE GROUND]





AN INTERFACE BETWEEN HIGHLANDS AND LOWLANDS

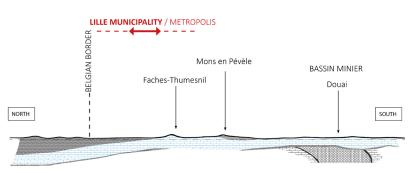
A PATH BETWEEN COASTAL PLAIN AND JORDAN VALLEY

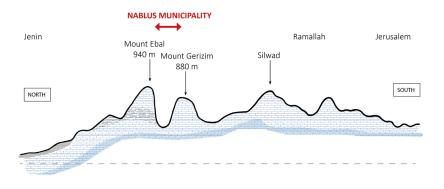


A GATE TO THE NORTH RIVERS NETWORK

A CROSSING POINT BETWEEN AL TUFFAH, ASKAR, AND HIWARA VALLEYS

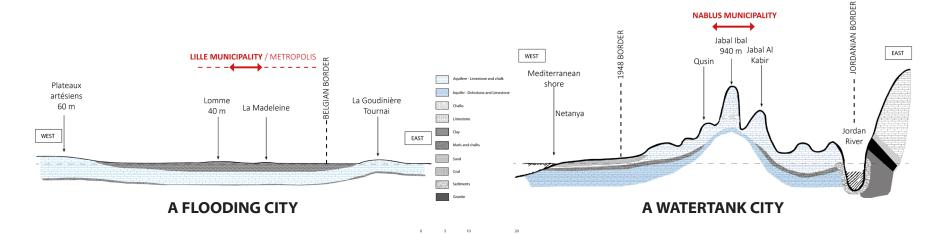






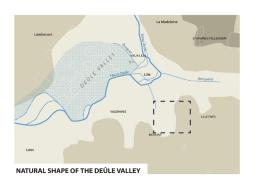
AN INTERFACE BETWEEN CHALK AND CLAY

A NEST BETWEEN TWO MOUNTAINS

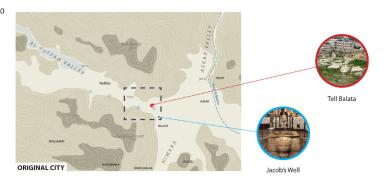




HUMAN HISTORIES EMBODYING THE GENIUS LOCI [THE HISTORY]

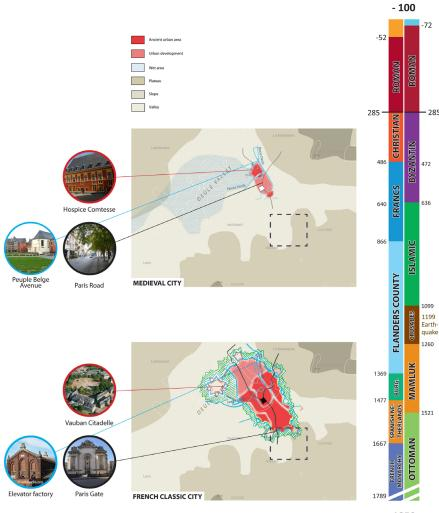


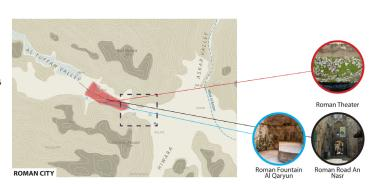


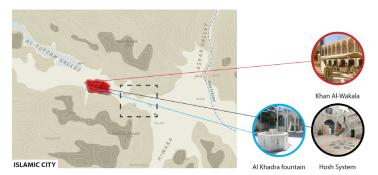


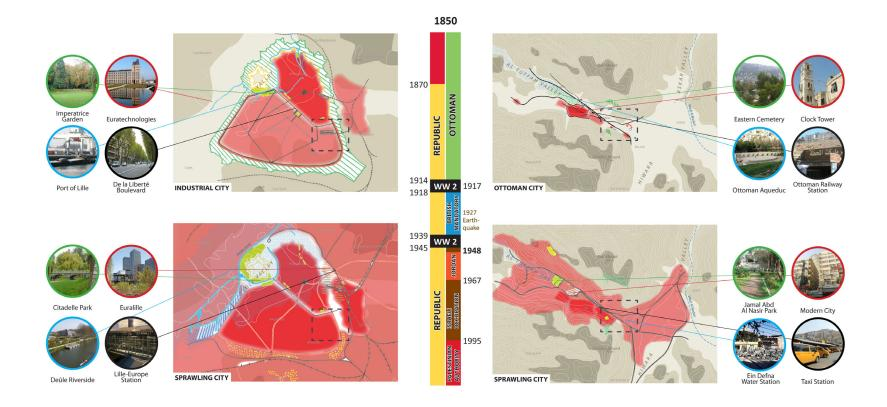








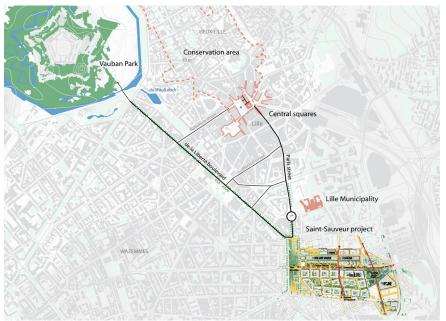


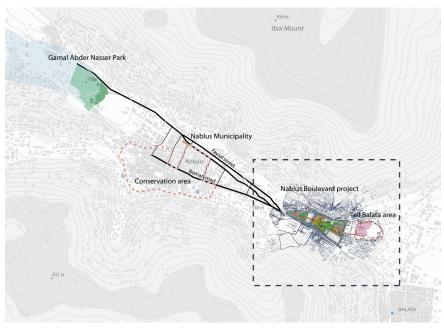






TO DRAW THE FUTURE FROM THE HISTORIC LAYOUT [THE PROJECTS]

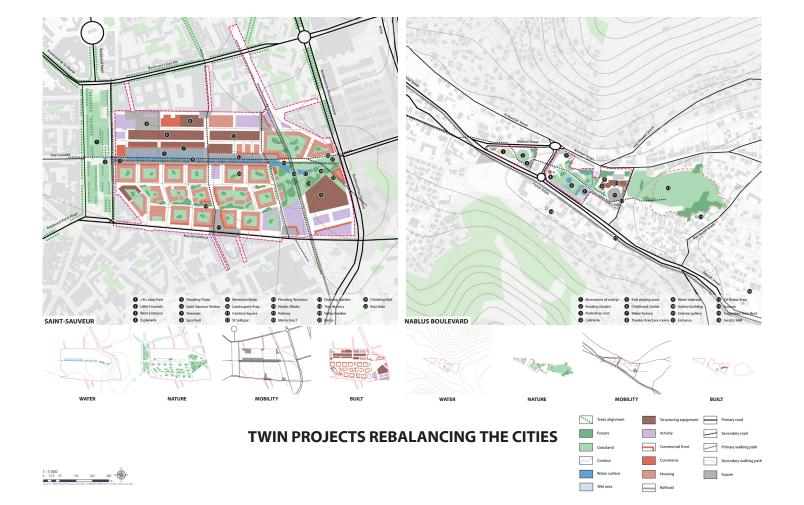




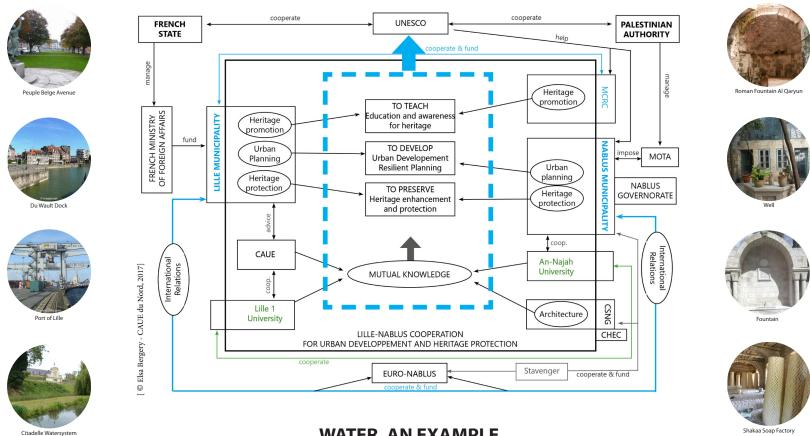
CONNECTING BOTH GREEN AND HISTORIC AREAS







GATHERING STAKEHOLDERS





THANK YOU FOR YOUR ATTENTION











